

Adams Homestead and Nature Preserve, North Sioux City


Spirit Mound Historic Prairie near Vermillion

### Discover your own South Dakota

For even more fun with Lewis and Clark, ask the park staff for a copy of the *Explore SD State Parks with Lewis & Clark* brochure. The brochure highlights the adventures of the Lewis and Clark expedition that took place in or near what are now South Dakota state park areas. Keep a journal of your physical activities in at least eight parks and be eligible to receive a **free pedometer** from the S.D. Department of Health.


In addition, special events are held at state parks throughout the year. Check the calendar online or in the *SD Park Times* for dates and times.

South Dakota state parks www.sdgfp.info/Parks (605) 773-3391



### Welcome to Kids in the Park with Lewis & Clark

The Lewis and Clark expedition had an amazing trip through present-day South Dakota in 1804 and 1806. As you do the fun activities in this book, you will learn more about what they saw and did in South Dakota, especially in areas that are now state parks. Our hope is that you will visit many of these parks to enjoy first-hand what the parks have to offer.

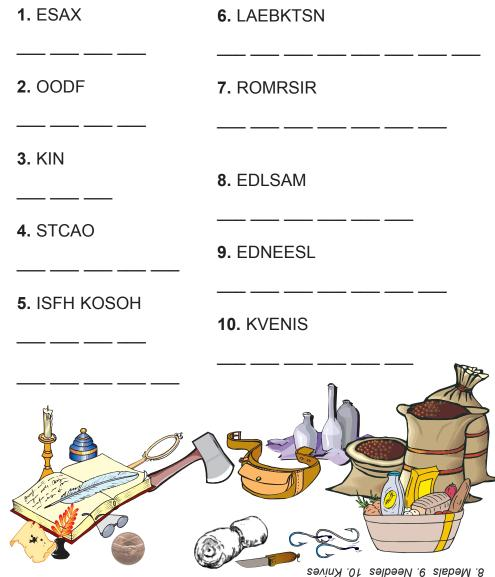


2004 SD Department of Game, Fish and Parks and the National Park Service

Permission is granted for teachers to reproduce any of these pages for classroom use. 3,000 copies of this activity book were printed at a cost of \$.43 each.



Imagine what the expedition had to pack to carry with them on their trip. Unscramble the words below to see some of the items packed by the expedition.



Answers: 1. Axes 2. Food 3. Ink 4. Coats 5. Fish Hooks 6. Blankets 7. Mirrors



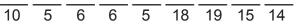
Sense



Lots of people were involved with the expedition. Meet a few of those people by using the code below to find their names.

| A=1 | D=4 | G=7 | J=10 | M=13 | P=16 | S=19 | V=22 | Y=25 |
|-----|-----|-----|------|------|------|------|------|------|
| B=2 | E=5 | H=8 | K=11 | N=14 | Q=17 | T=20 | W=23 | Z=26 |
| C=3 | F=6 | I=9 | L=12 | O=15 | R=18 | U=21 | X=24 |      |

1. U.S. President who selected Lewis to lead the expedition.



3 12 1 18 11

2. The person Lewis picked to be his co-captain.



3. Person who was elected near present-day Elk Point to replace Sargent Floyd who had died.

### 7 1 19 19

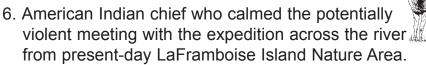
4. Name of the expedition's dog that was too tired to walk all the way to present-day Spirit Mound Historic Prairie.

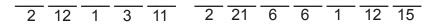


19 5 1 13 1 14

5. The name of the private who shot four elk at present-day Farm Island Recreation Area.

10 15 8 14 3 15 12 20 5 18



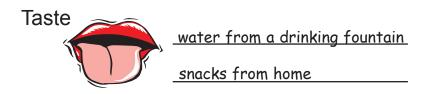


The Lewis and Clark expedition did a lot of scientific research on their trip. They used their five senses to help them learn.

Use your senses to learn more about a state park. List four things you find in nature with each of these senses.

| Touch | Smell |
|-------|-------|
|       |       |
| Hear  | See   |
|       |       |

The fifth sense is taste. Be sure you don't taste anything in nature without having a knowledgeable adult's approval. Captain Lewis tasted something he didn't know and was sick for several days.







Each day was a new time of exploration for the expedition. As you explore the park, look for–but don't touch–each of the following. Mark them with a check as you find them.

Wildflower

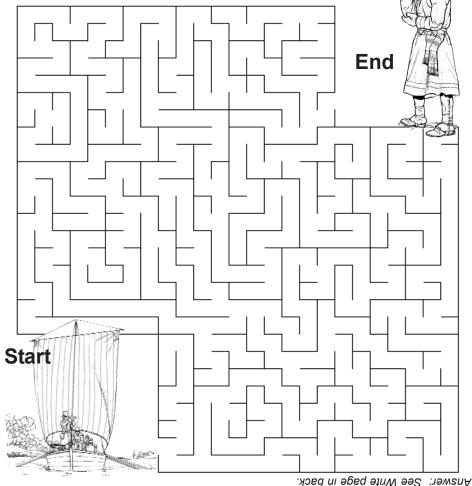
Round rock or pebble

10/11/11/4/11/11/11/11

- 🗌 Narrow, long leaf
- Plant with new growth
- Animal home
- $\Box$  Rotting log
- Seed
- 🗌 Animal path
- Creek or stream
- Spider web
- Sound of three different bird songs
- ] Woodpecker hole in tree
- Insect

The youngest member of the expedition, Private George Shannon, 19, was lost for nearly two weeks. Shannon became lost when he was sent to fetch strayed horses. Thinking the expedition had moved upriver without him, Shannon raced to catch up. He was found exhausted and starving in the area of present-day Snake Creek Recreation Area. He quickly learned that the expedition had been downstream from him the entire time.

Help the expedition catch up to Private Shannon.





Search



The state of South Dakota has approximately 60 state parks. Many of them have been developed along the Missouri River at sites that were significant to Lewis and Clark.

Find out the names of some of these parks by crossing out every other letter below, beginning with the second letter in each word.

1. Area where a member of the expedition shot the first buffalo.

### AEDNAOMIS HTOAMNEESMTFEOAID AGNSD NGAHTPUQRSE PERAEUSWEZRZVLE

2. Place where Clark wrote "We beheld a most butifull (his spelling) landscape."

### SWPAICRDIBT MFOGUHNED HJIKSPTOONRMILC PIRQASITRUIVE

3. At this present-day park, the expedition nearly lost their gear when the sandbar they were camping on disappeared into the river.

### WLESSRT BAEXNQD

4. A replica of an Arikara lodge, typical of the ones seen by the expedition, can be explored here.

WZEXSIT WSHAIBTWLMORCPK

5. It was near here that Private John Newman was punished and disbanded from the expedition because of his attitude.

WOEXSUT PVOTLELIORCBK

As the Lewis and Clark expedition traveled, they searched for plants to study. Search below to find plants that the expedition recorded as they journeyed through present-day South Dakota. Look for the **bold words** and circle them below.



# Travel with the expedition

West Whitlock

Recreation Area

Farm Island Recreation Area

West Bend

Recreation

G

12222

Buryanek & Snake Creek

areas

recreation

LaFramboise.

Nature

Area



A - Voting at presentday Elk Point. Name three qualities you look for in a leader.

**B** - Excited to hike to Spirit Mound, Name three things you would take with you on your hike (remember it is 1804).

**C** - Enjoying your visit with members from the Yankton Sioux tribe. Name two gifts the expedition could give them.

**D** - Lost Private Shannon. Go looking for him and miss a turn.

E - Excited to find Private Shannon, jump ahead one space.

F - Nearly lost the campsite on a sandbar due to rising water. Jump ahead one space to stay out of the water.

G - Eat fresh elk hunted in the area and relax after the meal. Pretend to snore.

**H** - Negotiate with the Teton Sioux.

Explore an Arikara earthen lodge home. Name three things you would expect to see in the home.

The expedition passed 1806 through what is now South Dakota both in 1804 and on the way home in 1806. Travel with them as they make their way on the Missouri River.

J - It takes time for the expedition to get to the Pacific Ocean and back. Skip two turns.

**K** - Returning through present-day South Dakota in 1806, the members of the expedition saw many of the same animals they saw on their way north in 1804. Name four of these animals.

L - Too windy to be on the river. Skip a turn.

M - Beautiful day. Stand up and look around.

**N** - Anxious to get back to your family, jump ahead two spaces.

**O** - Calm day on the water, so you make good progress. Jump ahead one space.

**P** - See lots of birds today. Make two different bird calls.

Q - Find more plants to study. Name three of the plants you find.

М

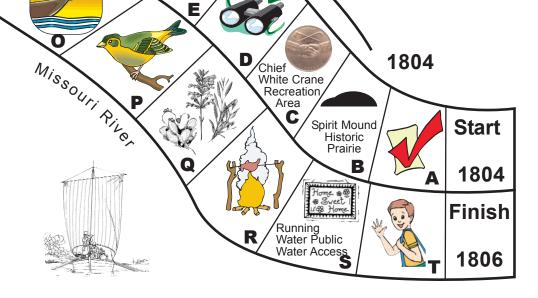
R - Have a delicious dinner over the campfire. Name what you ate.

S - So happy to be heading home. Sing "Row, Row, Row Your Boat."

**T** - Wave goodbye to present-day South Dakota as the expedition heads down river.

### To Play

- Cut out four small pieces of paper, all the same size.
- Number them 1 through 4 (one number on each paper).
- Have each person pick a pebble different from each other's.
- Put the numbered papers in a bag, or have one person hold them.
- Each player draws a number. Highest number goes first.
- In turn, each player draws a number and moves their pebble that number of spaces. Do the activity listed on the left page that matches the letter on the square.
- Return the paper after each draw.
- Play continues until a person crosses the end line and leaves present-day South Dakota.



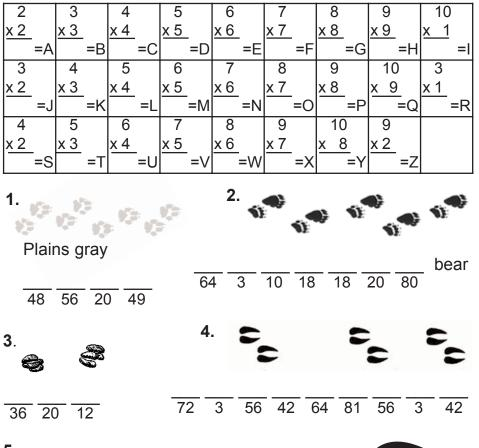


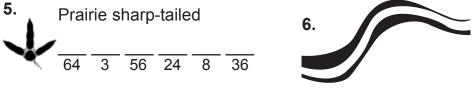


Lewis and Clark saw many different things as they traveled in present-day South Dakota. We can still find many of these today. Look for the items pictured below as you travel or visit the South Dakota state parks and draw an X on the picture as you find them. Try to get five in a row, either across, down, or diagonally.

| Lake        | Animal's<br>Home | Stars                             | Reptile             | Hill        |
|-------------|------------------|-----------------------------------|---------------------|-------------|
| Butterfly   | Waves            | Hawk                              | River               | Duck        |
| Prairie     | Mud              | EDEG                              | Animal<br>Droppings | Rain        |
| Valley      | Furry<br>Animal  | Marsh                             | Forest              | Wildflowers |
| River Bluff | Clouds           | کھ<br>ج کھ کھ<br>Animal<br>Tracks | Moon                | Creek       |

The Lewis and Clark expedition saw lots of animal tracks in present-day South Dakota. To find out what animal made the tracks that Lewis and Clark saw here, multiply the numbers to complete the code.





15 15 20

3

4

Answers: 1. Wolf 2. Grizzly 3. Elk 4. Pronghorn 5. Grouse 6. Rattlesnake

36

8

42

12

4

36



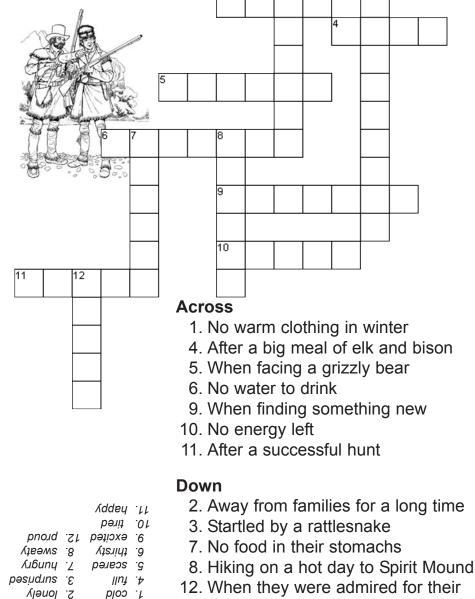
The men of the expedition needed a lot of energy to do all that had to be done. Circle the physical activities that these men would have done. Which activites do you enjoy doing?



Experience



The men of the expedition had many different experiences. Do this crossword puzzle to help think about how these events made them feel.



good work

имод

ACross



Map 💮

In order to maintain their energy, the men had to eat a lot of food. They often ate nine pounds of meat per person per day. Using American sign language finger spelling, decipher some of the foods eaten by the expedition.

$$( = A ) = E ) = I ) = O ) = U$$









10. W PLD PL MS



Amswers: 1. Venison 2. Elk 3. Corn 4. Bison 5. Squaash 6. Fish 7. Beans 9. Gound Poteto 10. Wild Birwers 10. Wild Brapes The Lewis and Clark expedition traveled up the Missouri River in 1804, and came back through present-day South Dakota as they headed south in 1806.

Draw the correct symbol on the appropriate place on the map.



**West Whitlock Recreation Area** has a replica of an Arikara lodge like Lewis and Clark saw. It is located west of Gettysburg on the east side of the river.

Spirit Mound Historic Prairie is about six miles north of Vermillion. It is one of the few places you can stand today and know that Lewis and Clark stood there, too.



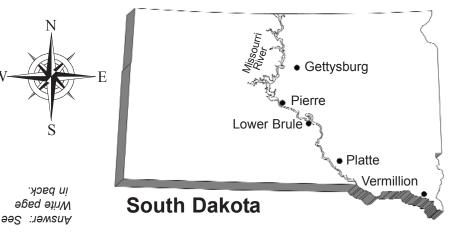
It was along the river near **Snake Creek Recreation Area**, west of Platte, where Private Shannon was found.



The expedition almost lost their gear on a sandbar near present-day **West Bend Recreation Area**, found across the river from Lower Brule and a few miles north.



The quick thinking of Chief Black Buffalo across the river from Pierre, near **LaFramboise Nature Area**, saved the expedition from getting into a fight.

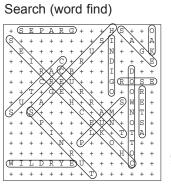


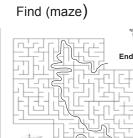
# Write

Lewis and Clark kept a journal of their experiences during the expedition. Use this space to write some of your experiences on your journey through South Dakota state parks.



#### Answers to puzzles











# Recreation Corps of Rediscovery.

### Dated this day of

